



Introduction to marine planning

North West Marine Plan – Preparation & Delivery

Cross Border Workshop Chester 21st August 2018





#### **Outline**


- MMO Who we are and what we do
- Why we are planning and the benefits
- Where plans are being developed and progress to date
- How we will be developing marine plans
- Why we are here

#### The MMO

#### Who we are and what we do?

- Est. 2009 through MaCAA
- NDPB reporting primarily under Defra
- Main responsibilities:
  - Statutory marine planning authority developing marine plans and issuing marine licences
  - managing fishing fleet capacity and quotas for fisheries
  - Marine conservation byelaws and enforcement for protected areas, species and habitats
  - responding to marine emergencies

#### **Legislation and Guidance**





UK Marine Policy

Marine Planning A guide for local councils

#### **Marine and Coastal Access Act 2009**

Legislative basis for a marine planning system

#### **Marine Plans**

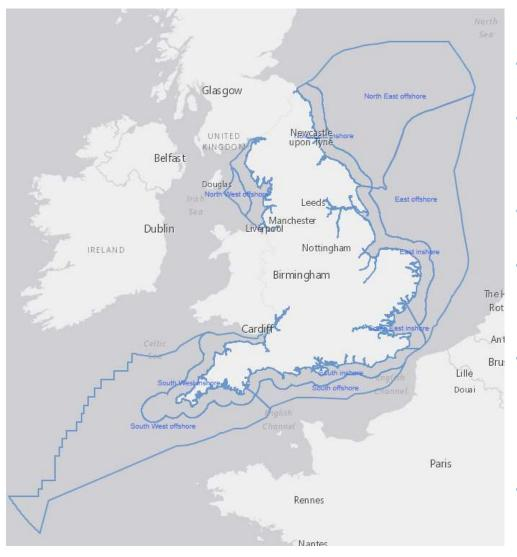
translate the MPS framework into detailed policy and spatial guidance for each Marine Plan area

#### MP in practise

MCAA S.58(1) Must take any authorisation or enforcement decision in accordance with plan

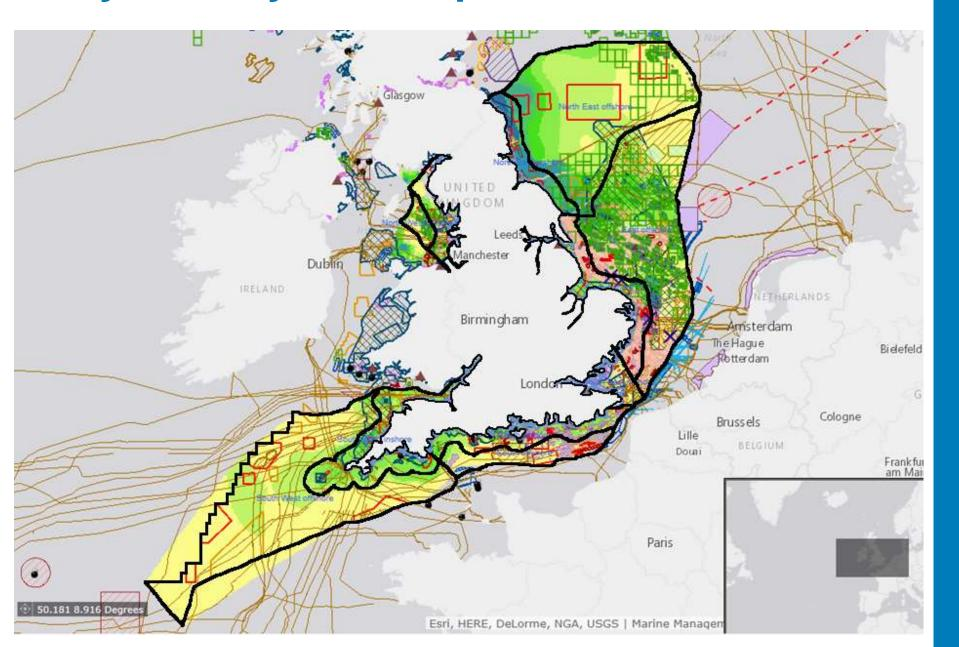
MCAA S.58(3) Must have regard to the plan in other decisions capable of affecting the UK marine area

#### **Marine Plan Areas**



- 11 plan areas
- Covered in 6 marine plans
- 20 year horizon
- Inshore (MHWS tidal limit to 12nm)
- Offshore (12nm 200nm or territorial limit)
- 3-yearly reporting once adopted


# Why? - Busy marine plan areas



# Key benefits of marine planning

makes sure the **right activities** take place in the **right place** and in the **right way** placing sustainable development at the centre of all decisions.

- managing the increasing demands on space and resources.
- greater clarity and guidance on what activity should or should not take place
- enables sustainable economic growth whilst protecting the environment
- stronger understanding of the local marine resources and activities and their potential
- providing local direction on how a marine area can be developed,
- better access to data



#### **Marine Plan Components**

National

Marine Policy Statement Plan Area

Marine Plan

Strategy Document: Vision, Objectives, Policies and Maps

Guidance

Implementation and Monitoring
Plan

Statement of Public Participation

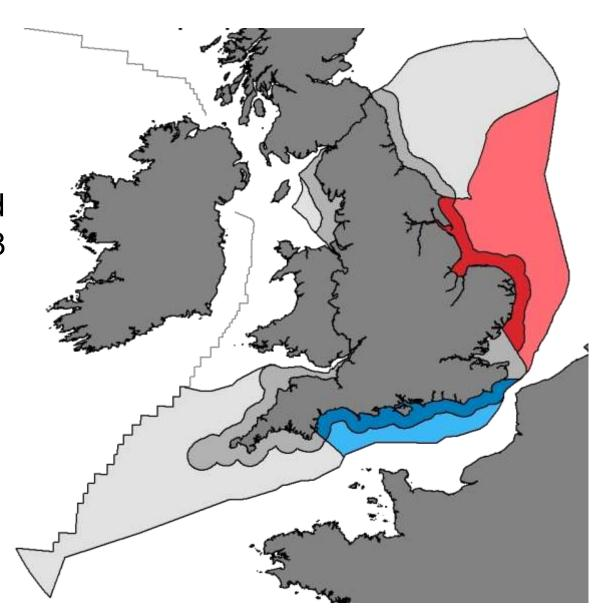
Sustainability Appraisal

Economic Assessment

Monitoring Reports

### **Progress to date**

- East inshore and offshore adopted April 2014
- South inshore and offshore July 2018



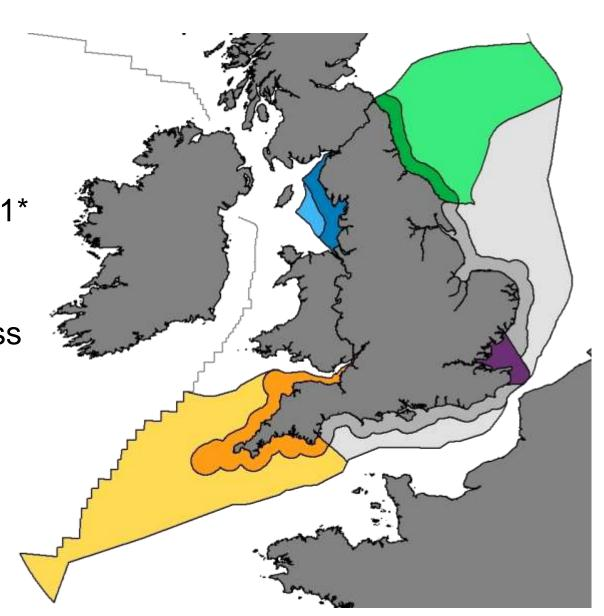
#### Remaining plan areas

 NE, SE, SW, NW developed concurrently

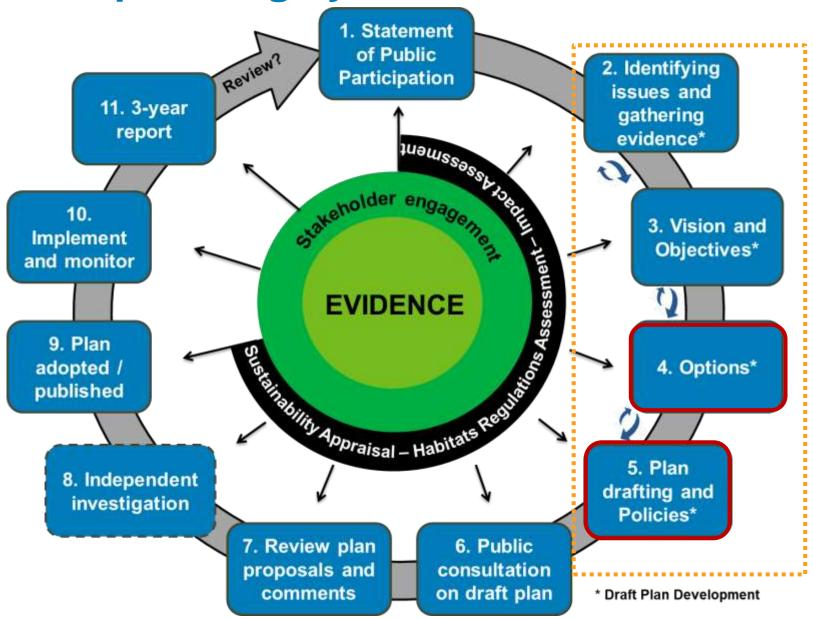
Publish all by 2021\*

 Use experience from East and South plan process

\* Adoption by 2021. Aim for June 2020 for contingency, or any Independent Investigation if required

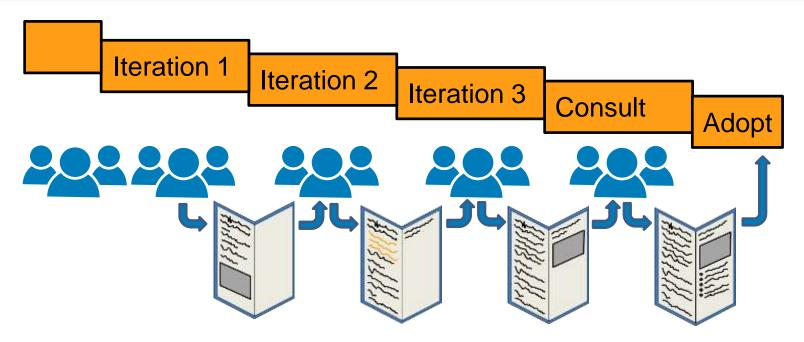


#### Marine planning cycle



#### Iterative plan development

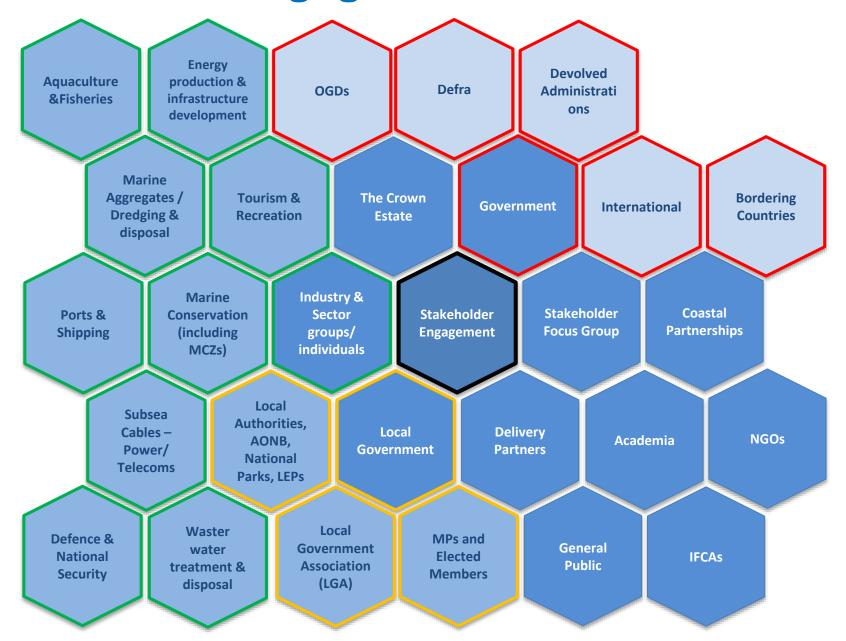
Identify, develop and test the plan material in repeated cycles with each iteration evolving and adding content



#### Benefits of iterative working

- Outputs delivered early to build on firm foundations
- Visibility and feedback opportunities at multiple stages
- Responsive to change

# Stakeholder Engagement



### Stakeholder engagement in the NW

- Launch events
- Issues with Evidence Workshops
- Local MO (Planning) meet with local stakeholders, attend their meetings and events
- Specific groups or fora, e.g. Local Authority elected members, LGA SIG, IFCA,

etc

- Informal consultations
- Iterations 1 and 2
- Summer Engagement

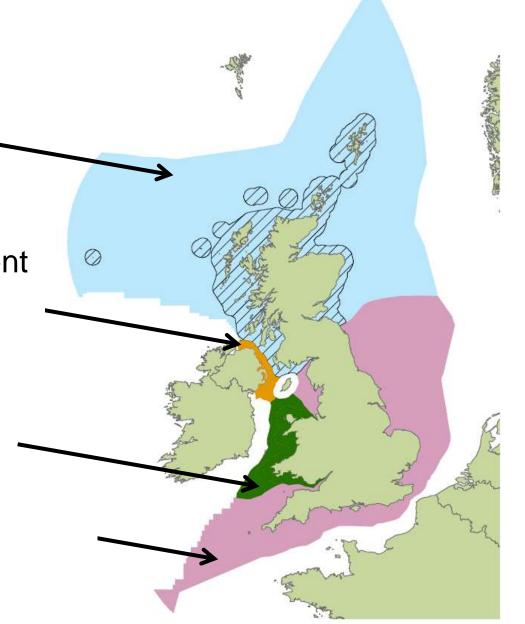
**UK marine planning authorities** 

Marine Scotland

Department of Agriculture, Environment and Rural Affairs

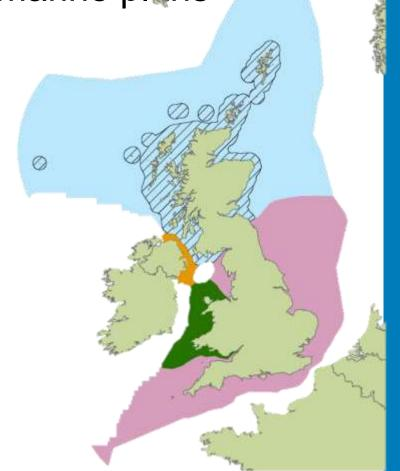
Agriculture, Veterinary, Food and Marine Department

Marine Management Organisation




# **Cross-border planning**

- MPS details out commitment to cross border planning
- Consultation on respective marine plans
- Ways of working
- Joint working
- Coastal Partnerships



# Why are we here today?

- Additional engagement EMFF
- Enhancing stakeholder engagement:
  - Hard to reach stakeholders
  - Cross-border engagement
- Your views of cross border issues?
- Cross border mechanisms?



### **Next Steps**

- Outputs from today will feed into our policy development work
- Mechanisms for cross border marine planning
- Follow-up workshop 2019
- Iteration 3 spring 2019
- Draft consultation end of 2019
- 3 year review process

# Questions?

Zoe McKay- North Shields zoe.mackay@marinemanagement.org.uk

Joe Smithyman—Preston (10<sup>th</sup> Sep) joe.smithyman@marinemanagement.org.uk

www.gov.uk/topic/planning-development/marine-planning www.mis.marineinformationsystem.org.uk

> planning@marinemanagement.org.uk 0191 376 2790