The New INTERREG Programme: Opportunities for 2014-2020




Caroline Salthouse
North West Coastal Forum Secretariat



Presentation

- Introduction to INTERREG
- The new funding round 2014-2020
- Relevant examples of coastal access funding
- Introduction to Atlantic Action Plan
- Potential for coastal access?





What is INTERREG?

- Structural funding ERDF
- Effectively 'Objective 3' for Territorial Co-operation
- Underpinned by Lisbon Strategy and Gothenburg Agenda
- Lisbon Strategy (socio/economic) focuses on growth and jobs
- Gothenburg Agenda (environmental) focuses on protecting the environment and achieving a more sustainable pattern of development
- Fifth round of funding 2014-2020

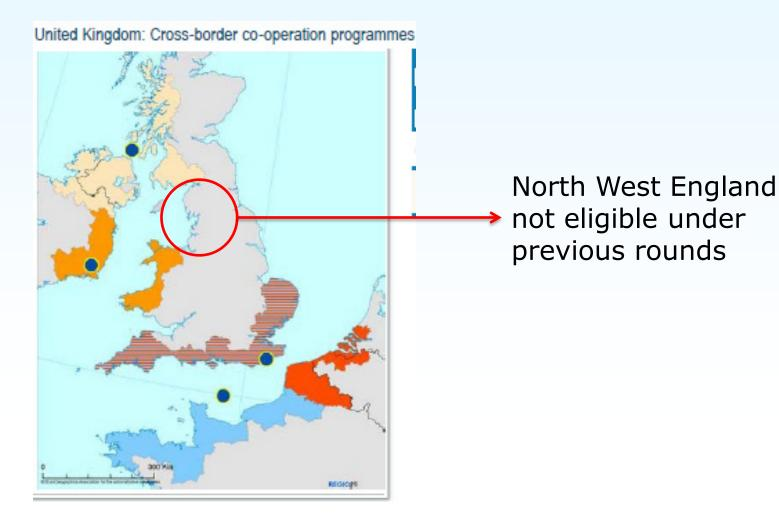


The INTERREG Programmes

- 3 strands:
- A Cross-border co-operation
 - » needs an international border within 150km
- B Transnational Co-operation
 - » several area-based programmes
- INTERREG EUROPE (formerly C) Interregional Co-operation
 - » Whole EU covered
 - » Focus on networking and exchange of best practice



INTERREG A



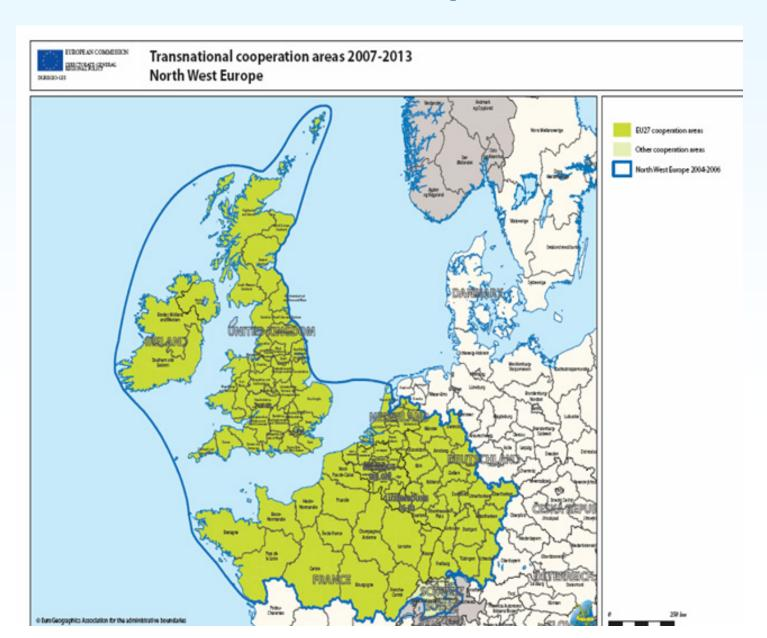


INTERREG VB

- Currently 13 area-based programmes
- North West England falls within 2 areas: North West Europe and the Atlantic Area
- Past funding rates have been 50% co-financing
- Past project sizes range from €0.2m €16m with an average of €3m
- Large scale capital expenditure has been possible /expected in previous rounds



North West Europe Area



INTERREG VB North West Europe

2014-20 thematic objectives agreed:

- Strengthening research, technological development and innovation
- Supporting the shift towards a low-carbon economy in all sectors
- Protecting the environment and promoting energy efficiency.



INTERREG VB North West Europe

Timetable:

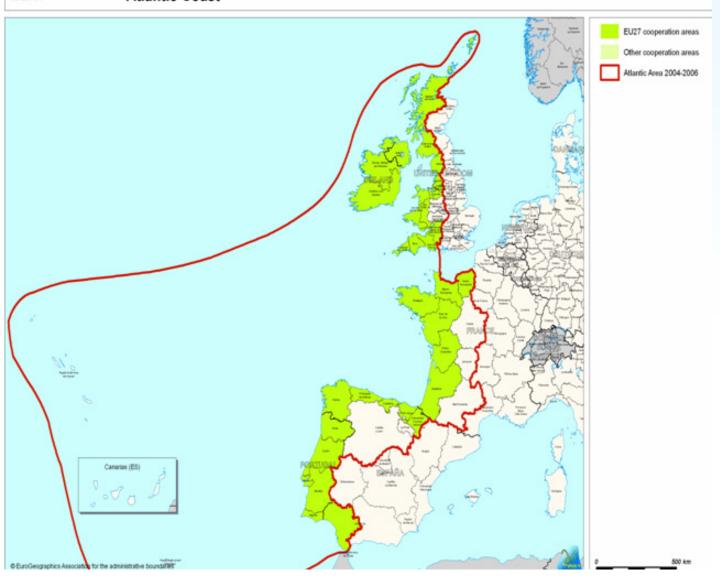
- Dec 13/Jan 14 final agreement by Member States and submission of the Operational Programme to the European Commission.
- Before summer 2014 approval by EC
- 2nd half 2014 first call for projects



Atlantic Area



Transnational cooperation areas 2007-2013 Atlantic Coast



INTERREG VB Atlantic Area

- Little detail available yet
- Website states 'The cohesion policy and the Programme future is being prepared in the context of the Europe 2020 Strategy, i.e. for smart, sustainable and inclusive growth'
- A working group is developing the first steps towards the drafting of the new Operational Programme (comprises all member states participating in the current Programme).
- Conducing a survey for stakeholders to collect opinion on major issues re the preparation of the next Programme.
- No timeline available yet but should be similar to NWE



INTERREG EUROPE

- Little detail yet available
- Draft regulation for cohesion policy (2011)
- two major 'goals' for ERDF: Jobs & Growth and European Territorial Cooperation.
- Interregional cooperation will continue to exist to "reinforce the effectiveness of cohesion policy"
- BUT unlikely to be a suitable vehicle as previous programme restricted capital spend to 10% of budget



INTERREG EUROPE

Timeline:

- Dec 2013 final draft of operational programme presented
- March 2014 stakeholder consultation results
- End of March 2014 OP presented to European Commission
- June 2014 Programme Manual and Application Form available



INTERREG Budget

Overall €8.9 billion for European Territorial
 Cooperation for 2014 – 2020

» IVA: €6.6 billion

» IVB: €1.8 billion

» INTERREG EUROPE €500 million





Things to note 1

- "nothing is agreed until everything is agreed"
- Strict requirements re:
 - » type of organisation eligible to be a partner
 - » finance and audit, other reporting (streamlined across all programmes for 2014-2020)
- Previous programme needs:
 - » Innovation!
 - » At least 2 member states (usually more)
 - » Transferability of knowledge, experience, policy, etc.



Things to note 2

Prospective partners need to have:

- Good bank balance as payments retrospective can be up to a year
- Good management mechanisms built into the project
- A crystal ball (to predict your budget accurately, especially given exchange rate fluctuations)
- Patience and the ability to compromise 'for the greater good' of the partnership



Example: North Sea Trail

- NAVE Nortrail Project
- INTERREG IIIB North Sea Programme
- Aimed to create a series of footpaths around the North Sea Coast to enable people to
 - » enjoy walking in these special coastal landscape
 - » to discover the special things about these places
 - what makes them different and what gives them a common North Sea culture.
- Created / regenerated footpaths
- Improved access to heritage features
- Worked with business community/tourist industry to ensure areas benefited economically







Enjoy the North Sea Trail

Come and enjoy the very best of the North Sea's beautiful coastline on the North Sea Trail. Walk in the footprints of famous explorers, capture the view from towering cliffs and learn how the North Sea has shaped the landscape and lives of people beside it for generations. The North Sea Trail is more than just a path...you'll have a





Walk a little way, walk far.

We will inspire you to seek out the special corners of the North Sea coast and make it easy for you to plan your own special journey of discovery. How to get there, what to do, where to stay and what not to miss. Walk on!

Read more....



Discover what makes the North Sea coast so special.

Use our interactive maps and create your own guide. Find out how lives are shaped by the sea... culture and traditions... historical routes... buildings and architecture... working lives... and explore this unique natural world.

Read more...

The North Sea Trail on your smartphone or PDA

You can use the North Sea Trail from your own smartphone or PDA by directing your Internet browser to the address http://www.northseatrail.org/pda. From here you will have access to most of the information that is available on this web site. You can search for articles, display them as dots on a map and click on them to read the full text of the original articles.

Read more about the mobile services



The copyright to data shown in the map services on these pages belong to Statens Kartverk (Norway), Ordnance Survey (UK), Lantmatningsverket (Sweden), Kartfabriken (Sweden) and NIMA for overall DCW data. Special restrictions apply to maps from the UK. Users are not permitted to reproduce or show maps derived from this site in any other context, detached from these services.

www.northseatrail.org



Action Plan for a Maritime Strategy in the Atlantic Area

'Delivering smart, sustainable and inclusive growth'

- 5 Atlantic Member States: UK, Ireland, France, Spain, Portugal
- Challenges:
 - » Delivering growth ('Blue Growth' agenda)
 - » Reducing carbon footprint
 - » Sustainable use of the sea's natural resources
 - » Effective responses to threats and emergencies
 - » Implementing an ecosystem based management approach to Atlantic waters
- Implementation through to 2020



Atlantic Action Plan Priorities

- Promote entrepreneurship and innovation
- Protect, secure and develop the potential of the Atlantic marine and coastal environment
- Improve accessibility and connectivity
- Create a socially inclusive and sustainable model of regional development...
 - » Specific Objective: preserving and promoting the Atlantic's cultural heritage



Preserving and promoting the Atlantic's cultural heritage

- Combating seasonality and improving prospects for SMEs through diversification of maritime and coastal tourism products and development of niche markets by investing in:
 - » marine sport, marinas and nautical leisure activities;
 - » identifying and promoting cultural and natural attractions of the Atlantic seaboard such as artisanal fishing, local cuisine and maritime heritage;
 - » protecting and restoring tourist attractions, including coastal and underwater cultural attractions and maritime heritage sites, with archaeological, ecological or historical value.



European Funding Relevance

- Timing fits with development of Common Strategic Framework (CSF) for European Structural and Investment Funds (ESIF)
- Thematic objectives of CSF:
 - » Supporting shift to low carbon economy
 - » Increasing capacity for research and innovation through education & training, plus industry – research links
 - » Enhancing competitiveness of SMEs particularly tourism, fishing and aquaculture
- ESIF includes INTERREG 2014-2020 programme



Potential for Coastal Access?

Improving coastal access alone will NOT win funding

FOR INTERREG SUCCESS WE MUST THINK OUT OF THE BOX!

- Irish or Celtic Seas Trail? Atlantic Seaboard Trail?
 Or some method to link with other areas in Europe?
- Linking maritime / cultural heritage?
- Sustainable transport (low carbon) linkages?
- Business diversification? Opportunities for SMEs?
- Health?
- Other???



