# UNDERSTANDING THE COASTAL COMMUNITIES OF THE NORTH WEST

## MAP BOOK

**JUNE 2009** 







### CONTENTS

#### NORTH WEST

- Map 1: Study of Coastal Settlements
- Map 2: Coastal Settlements Typology
- Map 3: Population Change 2001 2007 in the North West
- Map 4: Landscape and Heritage Features in the North West
- Map 5: Environmental Protection Features in the North West
- Map 6: Flood Risk Zones in the North West

#### CHESHIRE & MERSEYSIDE

- Map 7: Low Income Households in Cheshire and Merseyside
- Map 8: Overall Deprivation in Cheshire and Merseyside
- Map 9: Average House Prices in Cheshire and Merseyside
- Map 10: Landscape and Heritage Features in Cheshire and Merseyside
- Map 11: Environmental Protection Features in Cheshire and Merseyside

#### CUMBRIA

- Map 12: Low Income Households in Cumbria
- Map 13: Overall Deprivation in Cumbria
- Map 14: Average House Prices in Cumbria
- Map 15: Landscape and Heritage Features in Cumbria
- Map 16: Environmental Protection Features in Cumbria

#### LANCASHIRE

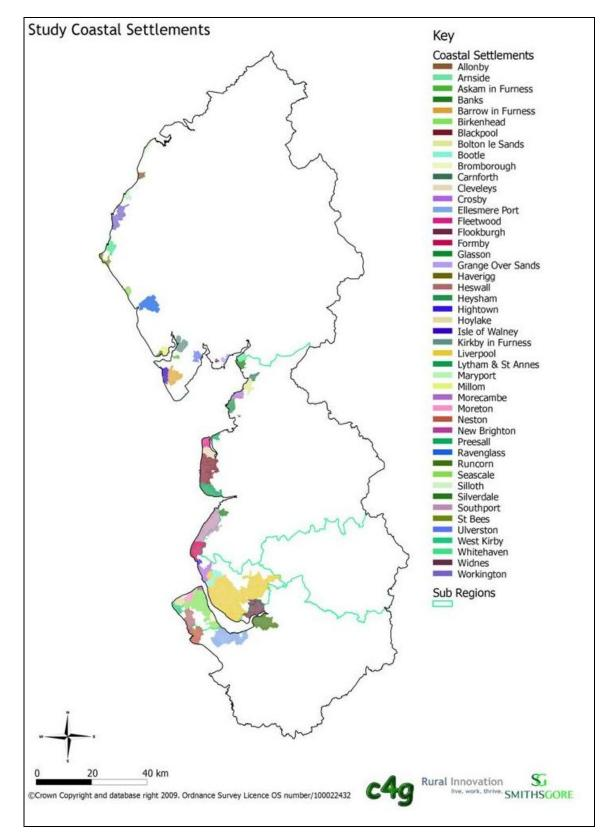
- Map 17: Low Income Households in Lancashire
- Map 18: Overall Deprivation in Lancashire
- Map 19: Average House Prices in Lancashire
- Map 20: Landscape and Heritage Features in Lancashire
- Map 21: Environmental Protection Features in Lancashire

#### **PREPARED BY:**

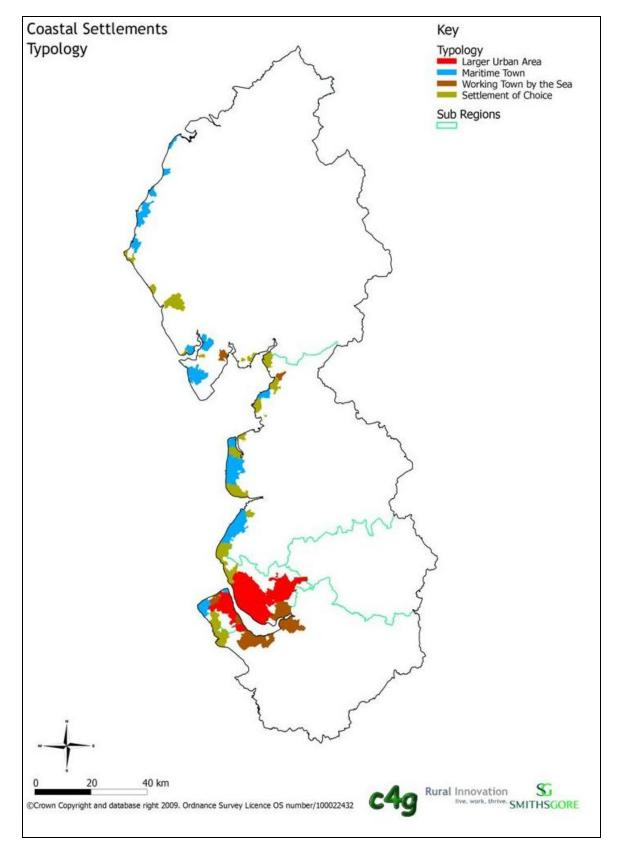
Rural Innovation live. work. thrive.



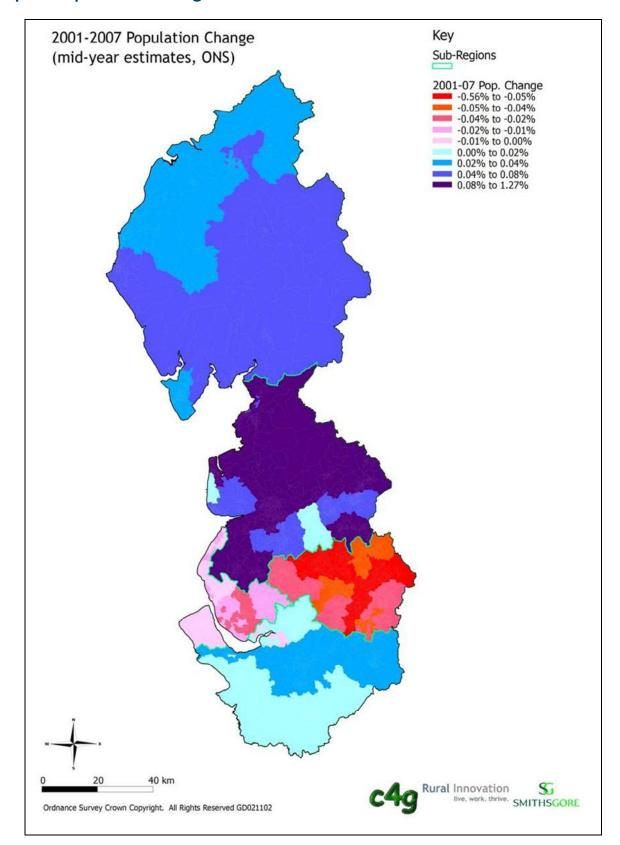




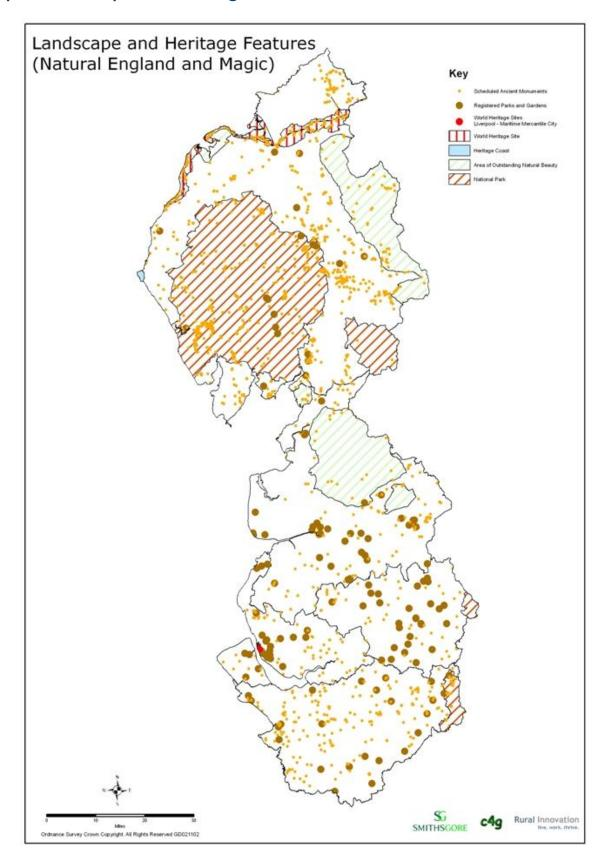
#### Map 1: Study of Coastal Settlements



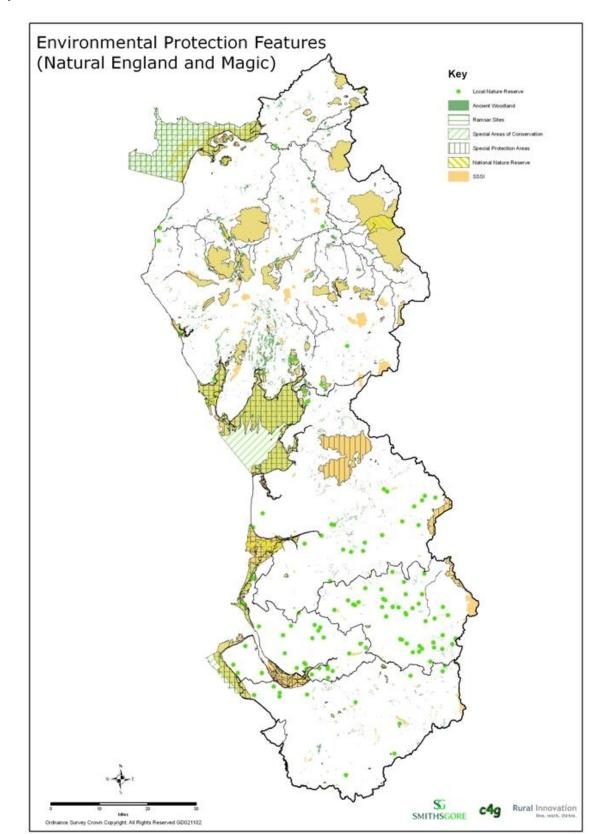
#### Map 2: Coastal Settlements Typology



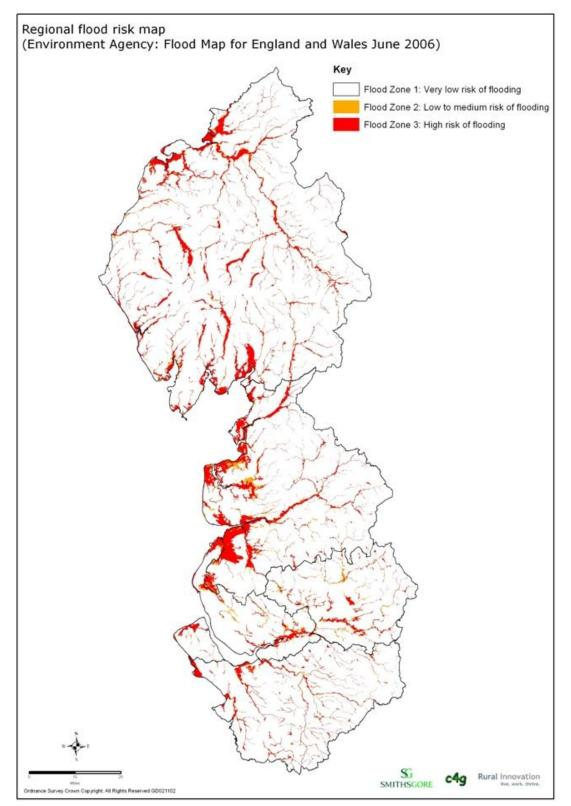
#### Map 3: Population Change 2001 - 2007 in the North West



#### Map 4: Landscape and Heritage Features in the North West

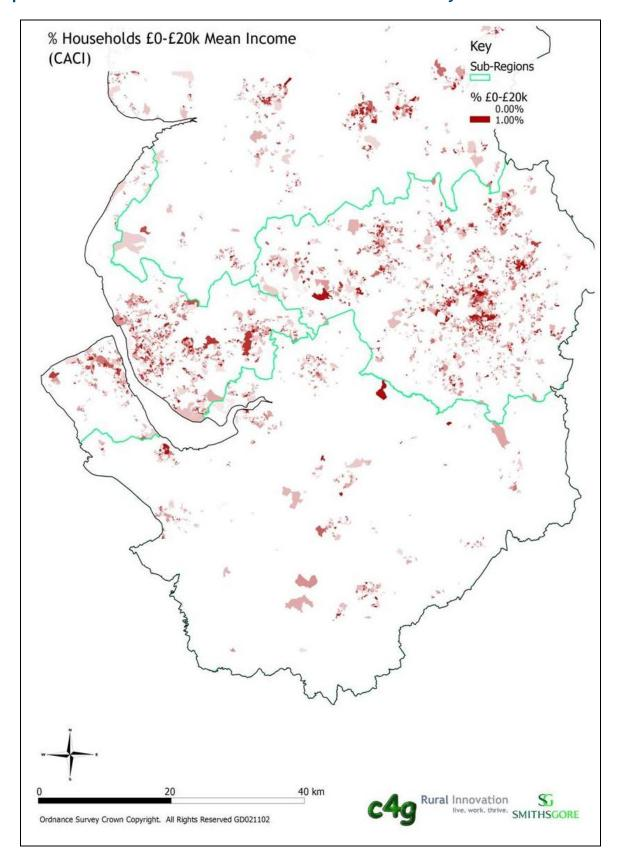


#### Map 5: Environmental Protection Features in the North West

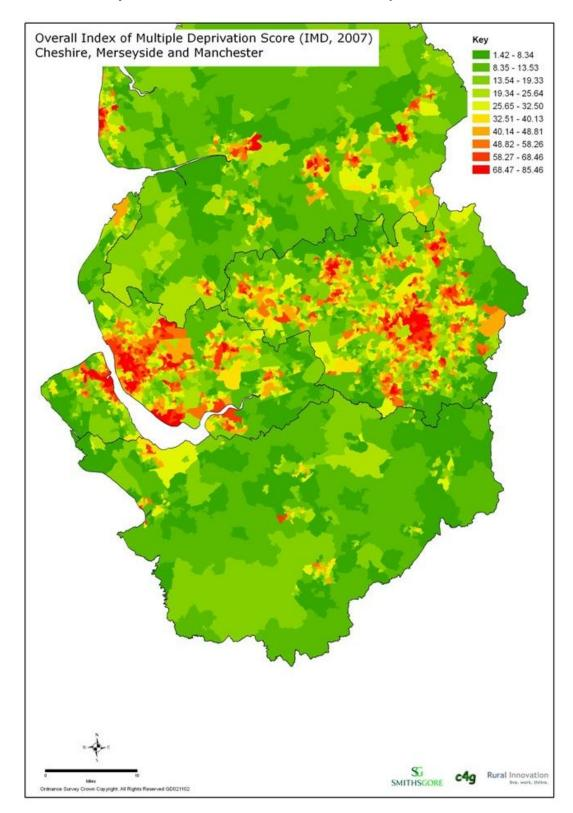


#### Map 6: Flood Risk Zones in the North West

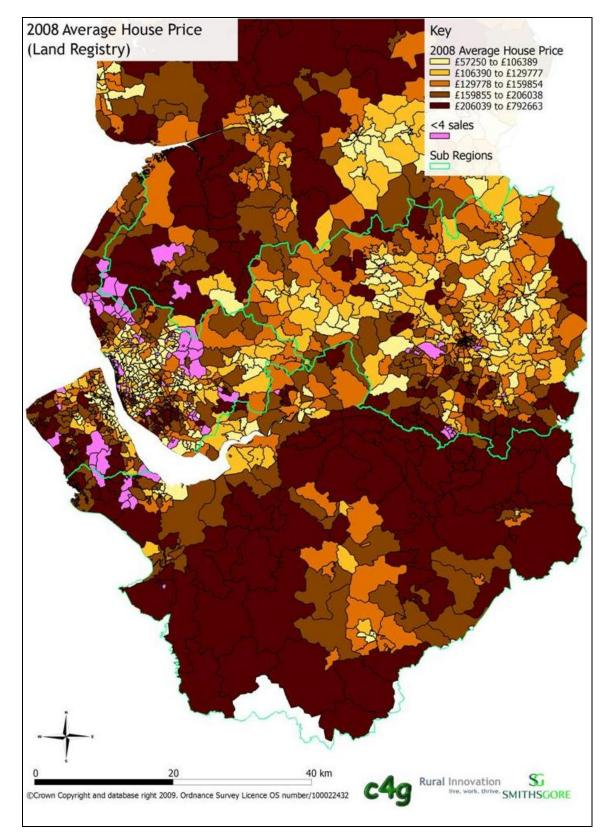
© Environment Agency copyright and/or database right 2006



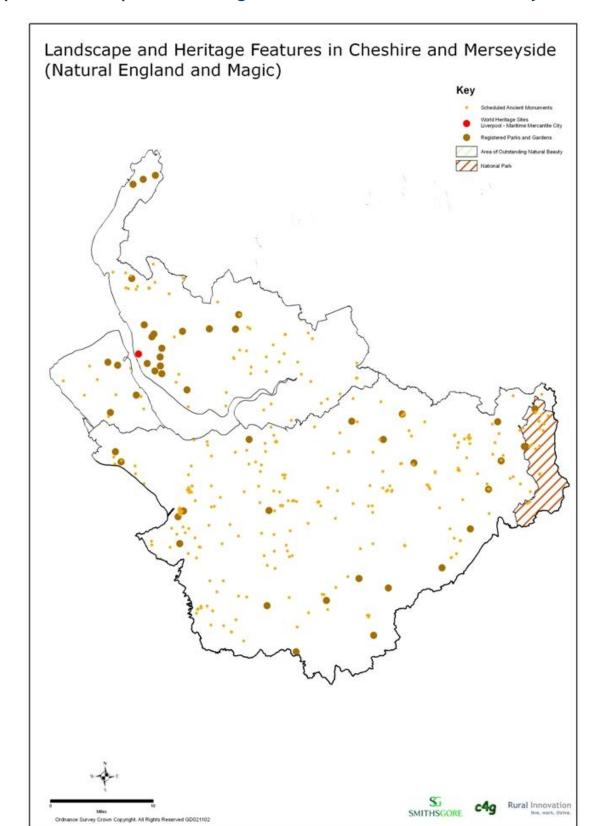




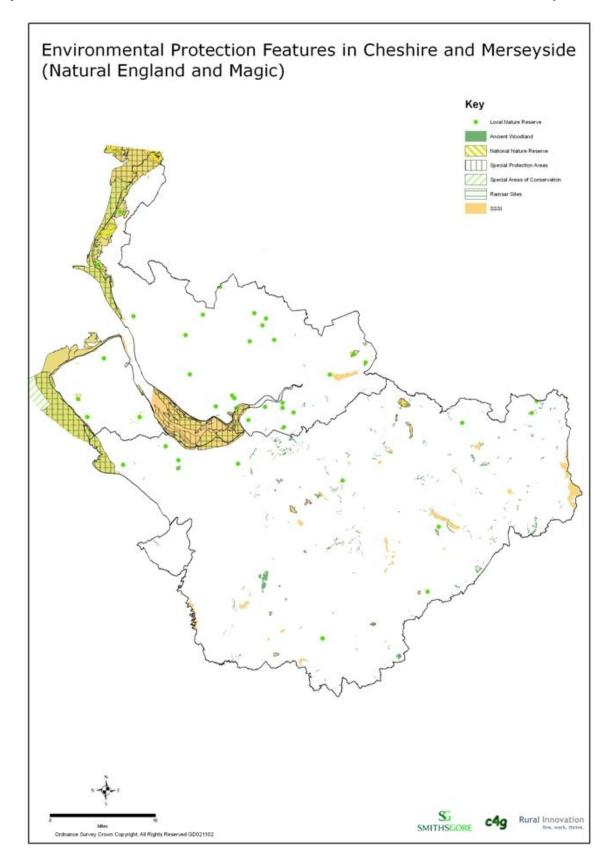
#### Map 8: Overall Deprivation in Cheshire and Merseyside



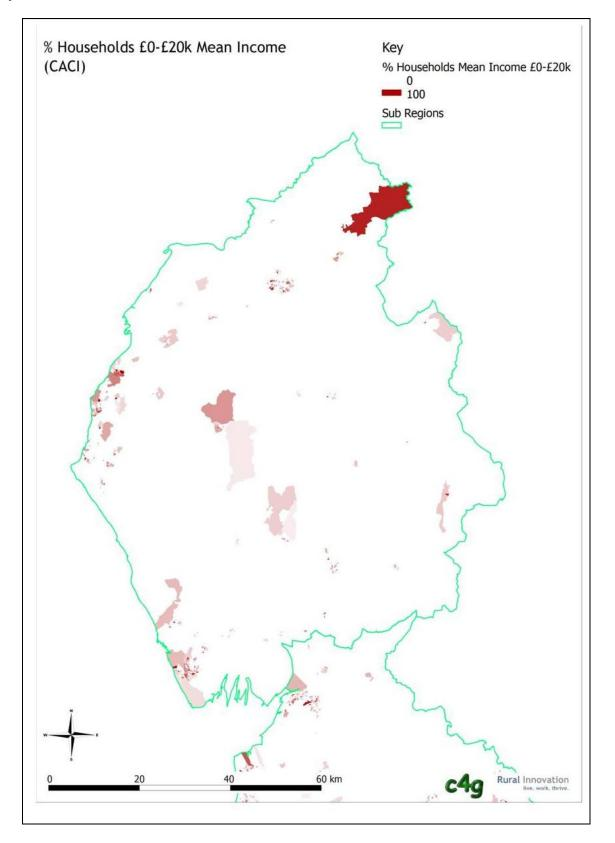
#### Map 9: Average House Prices in Cheshire and Merseyside



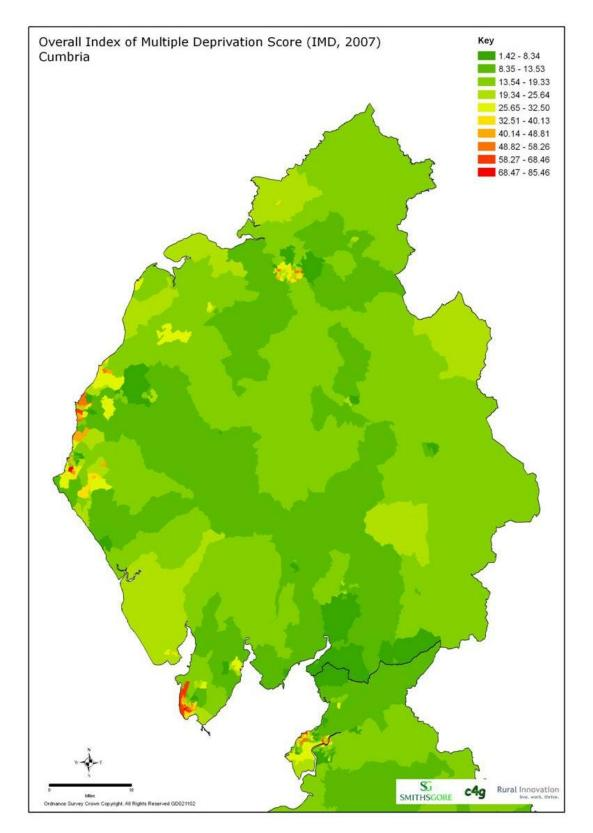
Map 10: Landscape and Heritage Features in Cheshire and Merseyside



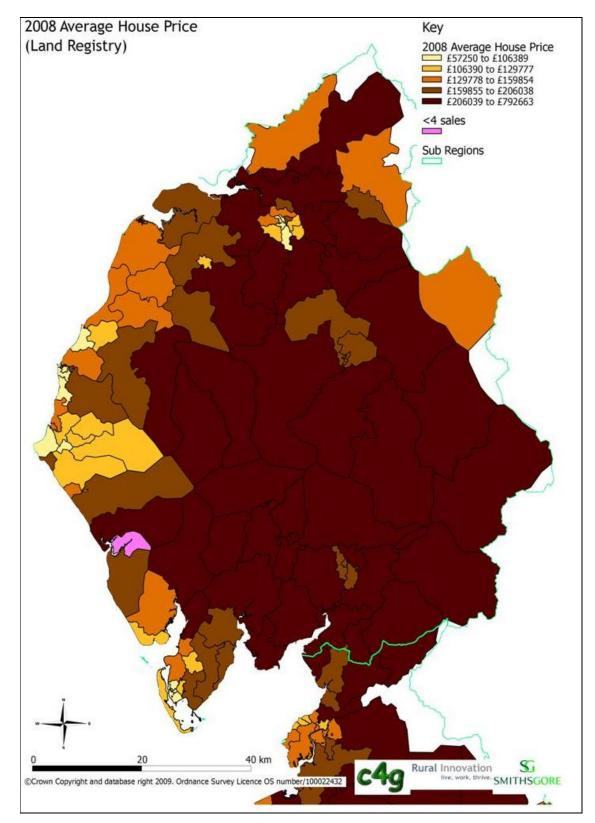
#### Map 11: Environmental Protection Features in Cheshire and Merseyside



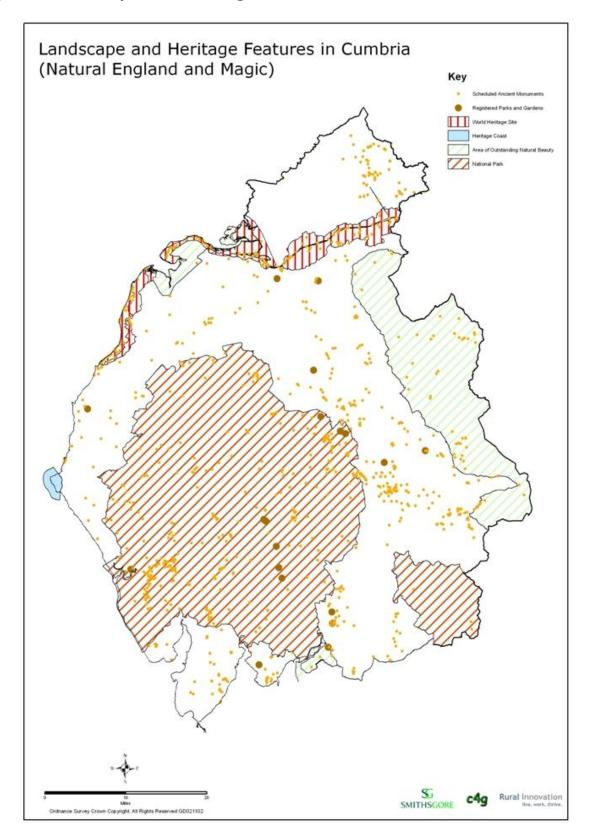
#### Map 12: Low Income Households in Cumbria



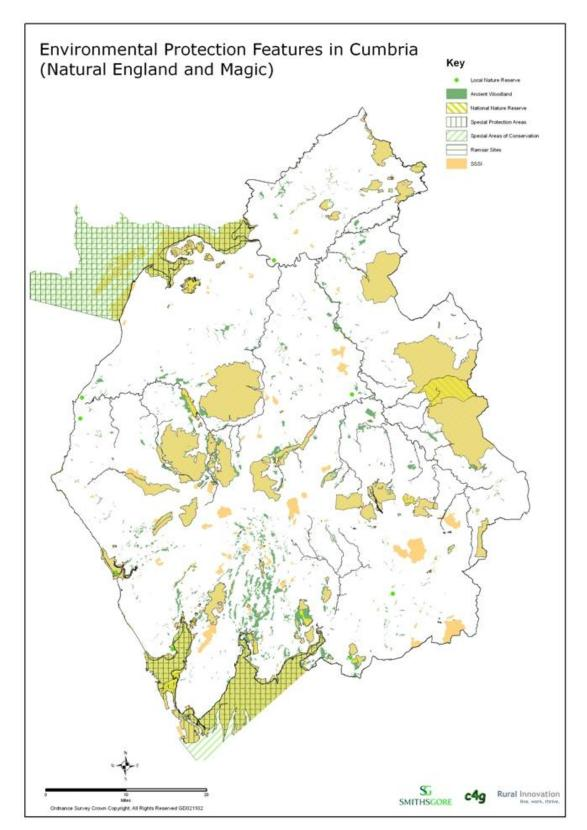
#### Map 13: Overall Deprivation in Cumbria



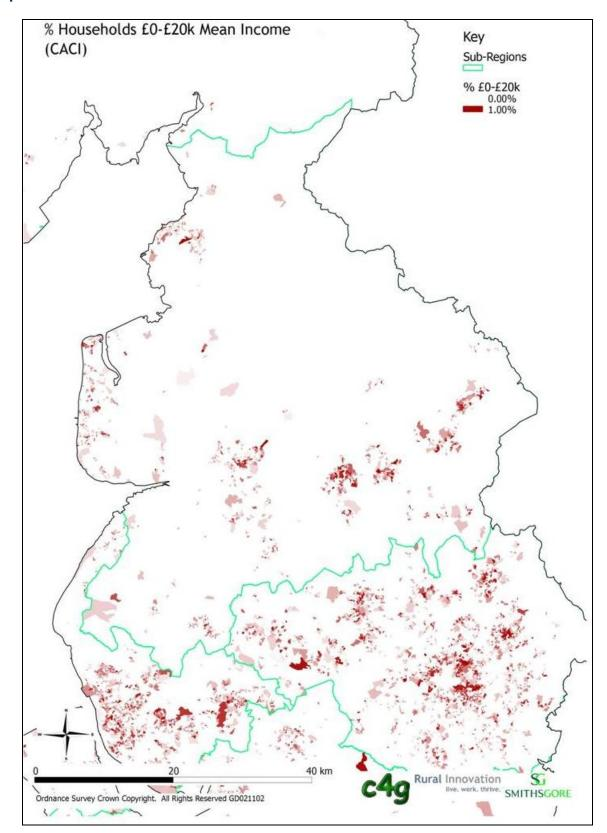
#### Map 14: Average House Prices in Cumbria



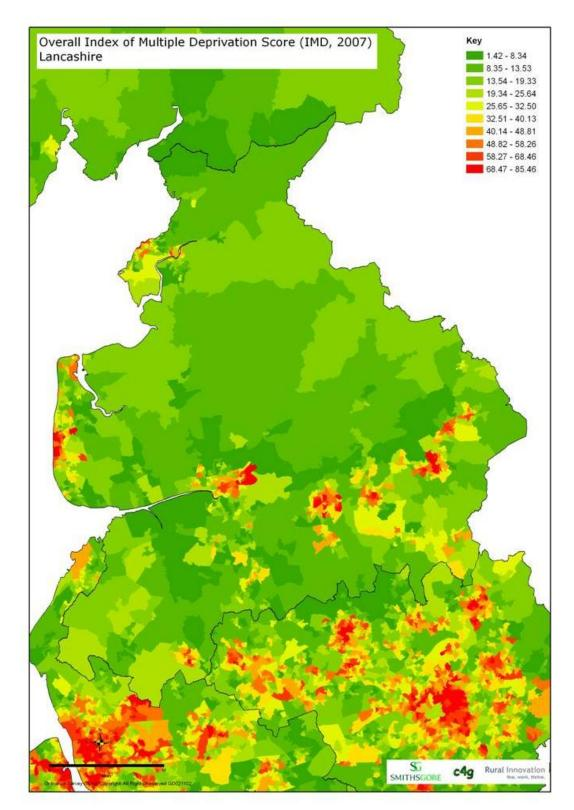
#### Map 15: Landscape and Heritage Features in Cumbria



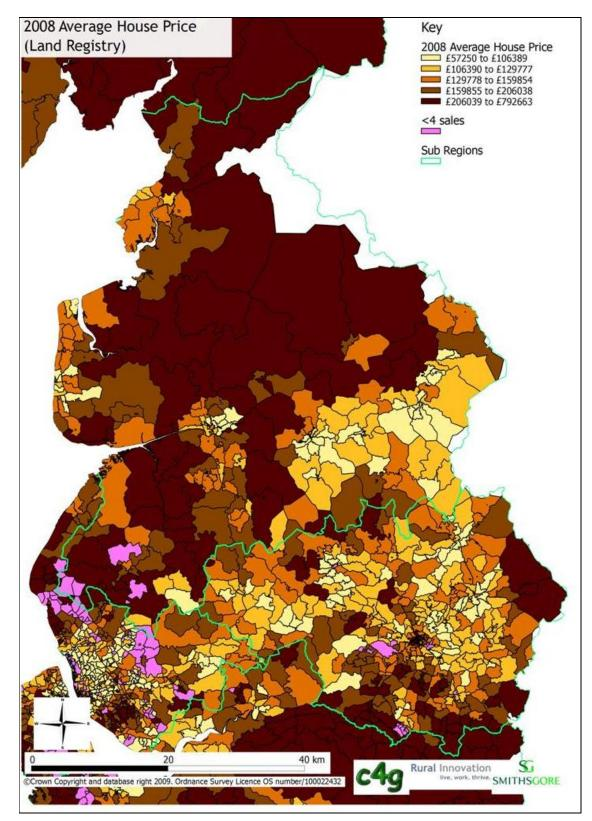
#### Map 16: Environmental Protection Features in Cumbria



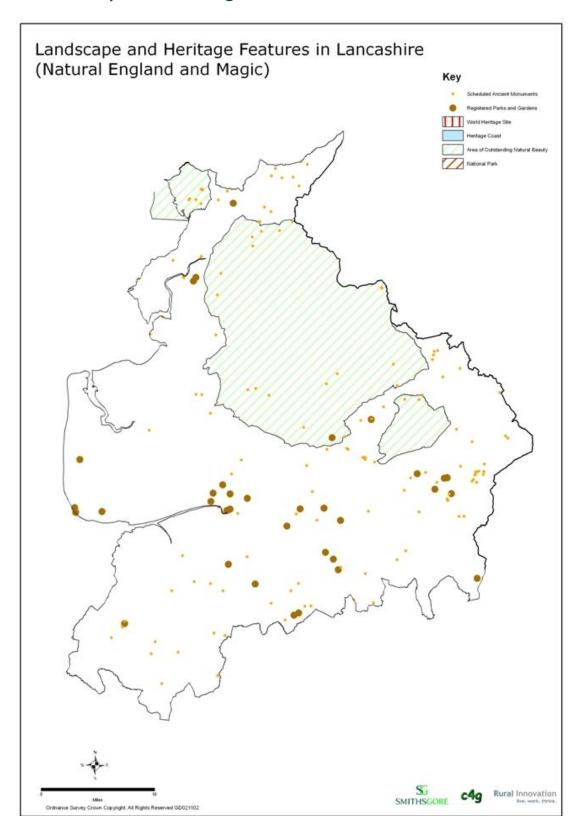
#### Map 17: Low Income Households in Lancashire



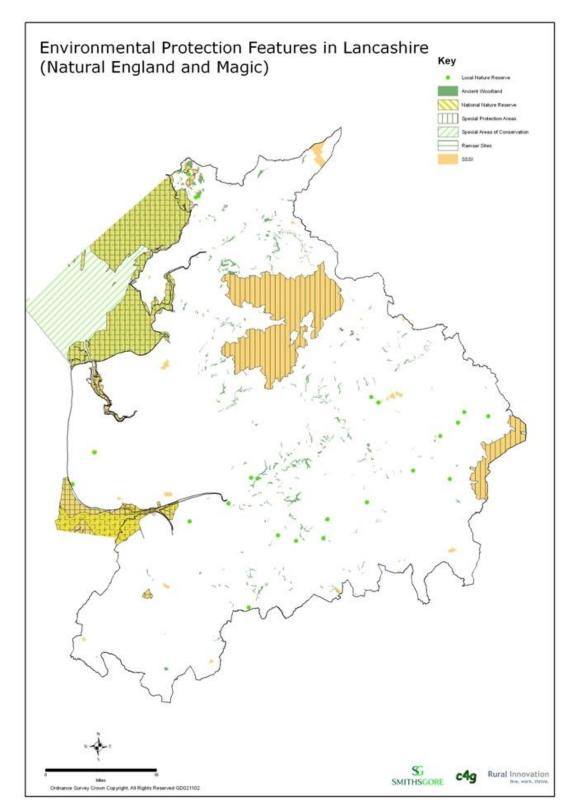
#### Map 18: Overall Deprivation in Lancashire



#### Map 19: Average House Prices in Lancashire



#### Map 20: Landscape and Heritage Features in Lancashire



#### Map 21: Environmental Protection Features in Lancashire